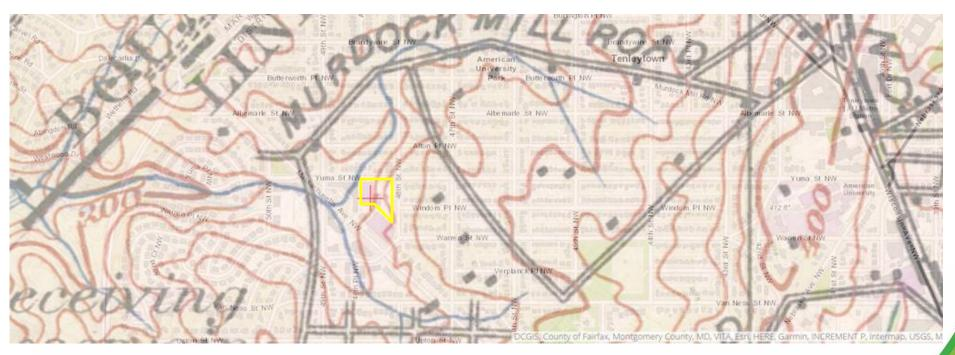


• 1900: When Murdock Mill Creek was still an open stream channel, the subject site had an elevation of approximately 265' (contour lines are 20' intervals)

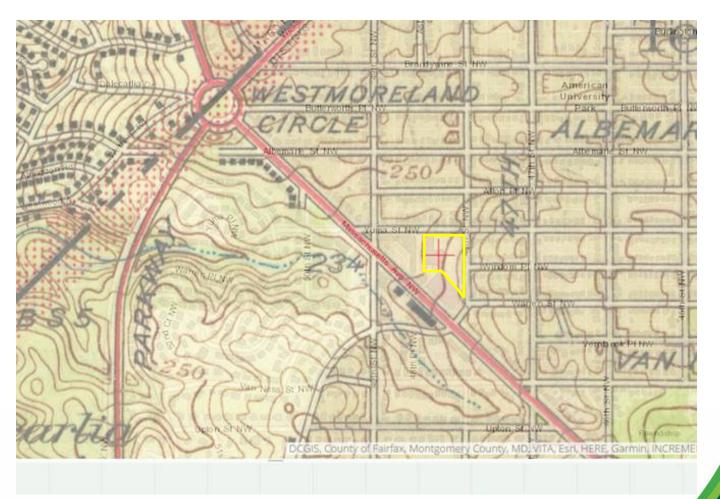


Sources

Historical Mapping: USGS Historical Topographic Map Explorer (http://historicalmaps.arcgis.com/usgs/)



- 1945: The street grid and approximate elevation of 48th Street were established
- 48th Street was, at its peak, approximately 265'
- Contour lines are 10' intervals

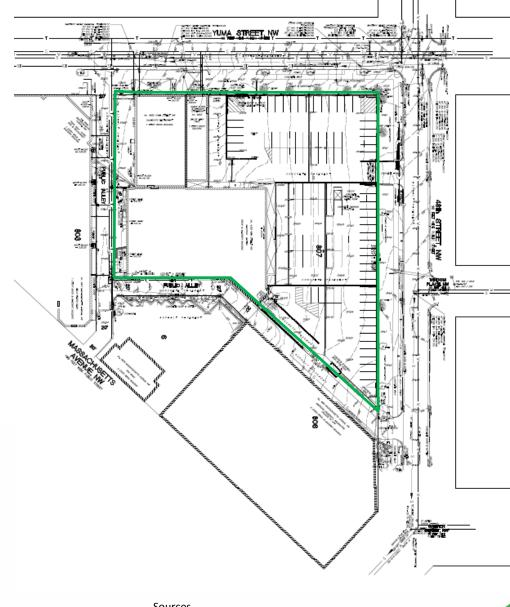


Sources

Historical Mapping: USGS Historical Topographic Map Explorer (http://historicalmaps.arcgis.com/usgs/)



- 2016: Existing Conditions survey indicates a peak elevation of 265.18' on 48th Street
- Contours lines are 1' intervals





Existing Conditions Survey (AMT, 2016)

